U.S. Customs and Border Protection OFFICE OF AIR & MARINE Assistant Commissioner's Report

January 26, 2011

CBP UAS Operations
National Air Security Operations
NASOC - Corpus Christi
Date: (B)(7)(E)

In Support Of: CBP-Air and Marine (B)(7)(E), (B)(7)(D) Sorties: 1 Flight/Float Hours (B)(7)(E)

NASOC-CC flew a federated mission with FHU (LRE Site) and DMA in the (B)(7)(E) investigated 1 sensor hit, negative results, and 1 agent call resulting in apprehension of 2 suspects (worked with (B)(7)(E) to search area). We also conducted a surveillance / photo reconnaissance of a (B)(7)(E) for (B)(7)(E), (B)(7)(D) That assignment came from the OIOC POC.

NASOC-CC is scheduled for federated operations with FHU and DMA on (B)(7)(E)

CBP-159 is at NASOC-CC in its shipping container awaiting the arrival of contractor personnel and equipment for assembly.

U.S. Customs and Border Protection CBP AIR & MARINE Assistant Commissioner's Report

February 9, 2011

NASO <u>C - Sierra</u> Vista
Date: (B)(7)(E)
In Support Of: CBP-Border Patrol
Sorties: 1 Flight/Float Hours(B)(7)(E)
Remarks:
Mission # 1: FHU(B)(7)(E)AZ1 - CBP119
CBP119 was <u>schedu</u> led for SV-DM Federated mission; (B)(7)(E) training flight
followed by $a^{(B)(7)(E)}$ operational support mission in the
(B)(7)(E) focusing on the $(B)(7)(E)$ for the (b) . During the
scheduled training event CBP 119 supported an $(B)(7)(E)$, $(B)(7)(D)$ to monitor
(B)(7)(E), (B)(7)(D)
activity was observed during surveillance. CBP 119 landed early (B)(7)(E)
(B)(7)(E) at Libby AAF.

U.S. Customs and Border Protection CBP AIR & MARINE Assistant Commissioner's Report

February 16, 2011

NASOC - Grand Forks

Date: (B)(7)(E)

In Support Of: CBP-Air and Marine

Sorties: 1 Flight/Float Hours (B)(7)(E)

Remarks:

NASOC-GF flew CBP108 (B)(7)(E) CBP108 provided persistent surveillance

in support of the $^{(b)}(7)(E)$ during an $^{(B)(7)(E)}$ operation. $^{(B)(7)(E)}$ $^{(B)(7)(E)}$, $^{(B)(7)(E)}$, $^{(B)(7)(D)}$

(B)(7)(E), (B)(7)(D)

Additionally,

NASOC-GF provided (B)(7)(E) of support to the Border Patrol consisting of SAR and EO/IR imagery.

NASOC-GF also completed a check ride on one sensor operator. LRE PIC currency was conducted for five AIA's. MCE PIC training was conducted for one AIA, and MCE currency was conducted for six AIA's.

Prepared by: Office of Air and Marine, (B)(6), (B)(7)(C)

U.S. Customs and Border Protection OFFICE OF AIR & MARINE Assistant Commissioner's Report

February 19 - 22, 2011

CBP UAS Operations
National Air Security Operations
NASOC - Cocoa Beach

Date: (B)(7)(E)

In Support Of: CBP-Air and Marine

Sorties: 1 Flight/Float Hours (B)(7)(E)

Remarks:

Conducted SO simulator and flight training for two SO's

(B)(7)(E), (B)(7)(D) requested support for DEU trying to locate (B)(7)(E), (B)(7)(D)
(B)(7)(E), (B)(7)(D)
At approximately the DEU tried approaching the vessel who fled, throwing over 2-3 bales. The DEU continued chase but lost the vessel.
Unknown at this time if the bales were recovered (B)(7)(E) conducted a search of passed coordinates and Islands in the vicinity. Unable to locate the vessel mentioned but multiple other vessels were detected and classified.

Next flight is scheduled for (B)(7)(E)

NASOC - Grand Forks

Date: (B)(7)(E)

In Support Of: (b) (7)(E)

Sorties: 1 Flight/Float Hours:

Remarks:

NASOC-GF flew CBP108 (B)(7)(E) NASOC-GF provided (B)(7)(E) of persistent surveillance to document and record patterns of life on one suspect in direct support to the (B) Additionally, MCE currency was conducted for seven AIA's, four MCE training events were completed on two AIA's, and one agent successfully completed a sensor operator check ride.

Prepared by: Office of Air and Marine, (B)(6), (B)(7)(C)

U.S. Customs and Border Protection OFFICE OF AIR & MARINE **Assistant Commissioner's Report**

February 23, 2011

CBP UAS Operations National Air Security Operations NASOC - Grand Forks

Date: (B)(7)(E)

In Support Of: (b) (7)(E)

Sorties: 1 Flight/Float Hours(B)(1)(E)

Remarks: CBP108 provided persistent surveillance in support of the (5) (7)(E)

during an (B)(7)(E), (B)(7)(D) operation. (B)(7)(E), (B)(7)(D) (B)(7)(E), (B)(7)(D)

(B)(7)(E), (B)(7)(D)

Prepared by: CBP Air and Marine, (B)(6), (B)(7)(C)

U.S. Customs and Border Protection **CBP AIR & MARINE Assistant Commissioner's Report**

February 24, 2011

CBP UAS Operations National Air Security Operations

NASOC - Cocoa Beach Date: (B)(7)(E)

In Support Of: CBP-Air and Marine

Flight/Float Hours(B)(7)(E) Sorties: 1

Remarks:

CBP 113 conducted training and Maritime Patrol in support of (B)(7)(E), (B)(7)(D)

Conducted a successful SO initial evaluation; returned early (B)(7)(E) into XMR.

Prepared by: CBP Air and Marine (B)(6), (B)(7)(C)

U.S. Customs and Border Protection OFFICE OF AIR & MARINE **Assistant Commissioner's Report**

March 1, 2011

CBP UAS Operations

National Air Security Operations

NASOC- Grand Forks Date: (B)(7)(E)

In Support Of: (b)(7)(E)

Sorties: 1 Flight/Float Hours(B)(7)(E)

Remarks:

NASOC-GF flew CBP108 (B)(7)(E) CBP 108

(B)(7)(E) LRE training was conducted for one AIA. MCE PIC currency was conducted for seven AIA's. CBP108 provided (B)(7)(E)of persistent surveillance in support of an ongoing investigation for (b) (7)(E)

Prepared by: Office of Air and Marine(B)(6), (B)(7)(C)

U.S. Customs and Border Protection OFFICE OF AIR & MARINE Assistant Commissioner's Report

March 5 - 7, 2011

CBP UAS Operations
National Air Security Operations
National Air Security Operations Center - Sierra Vista
Date: (B)(7)(E)
In Support Of: (b) (7)(E)
Sorties: 1 Flight/Float Hours(B)(7)(E)
Remarks:
CBP119 was scheduled to conduct a (B)(7)(E)SO training followed by a (B)(7)(E)law
enforcement mission supporting the \bigcirc focusing on the \bigcirc (B)(7)(E)
All SO training accomplished as scheduled.
During the operational segment CBP 119 assisted in an ongoing (b)
investigation. At the conclusion of the \bigcirc operation the GCS \bigcirc (B)(7)(E)

Prepared by: Office of Air and Marine (B)(6), (B)(7)(C)

U.S. Customs and Border Protection OFFICE OF AIR & MARINE Assistant Commissioner's Report

March 12-14, 2011

	CBP UAS Operations
	National Air Security Operations - Cocoa Beach
	Date: (B)(7)(E)
	In Support Of: CBP-Air and Marine
	Sorties: 1 Flight/Float Hours(B)(7)(E)
	Remarks:
	CBP 113 Maritime Patro <u>l in support of (B)(7)(E), (B)(7)(D)</u>
	Take off delayed Due to (B)(7)(E)
	Supported the $(B)(7)(E), (B)(7)(D)$
	go fast associated with smuggling and of interest to the 💇 . Aircraft located and
	(B)(7)(E), (B)(7)(D) ago. In addition Supported the
B)(Marine Unit by looking for $(B)(7)(E)$, $(B)(7)(D)$ from the $(B)(7)(E)$, $(B)(7)(D)$
	Also conducted surveillance of an (B)(7)(E)
	(B)(7)(E) collecting video image for future investigations and assessment.
	Next flight is scheduled for $(B)(7)(E)$

Prepared by: CBP, Office of Air and Marine, (B)(6), (B)(7)(C)

U.S. Customs and Border Protection OFFICE OF AIR & MARINE Assistant Commissioner's Report

March 18, 2011

<u>CBP UAS Operations</u>
National Air Security Operations
NASOC - Cocoa Beach
Date: (B)(7)(E)
In Support Of: CBP-Air and Marine
Sorties: 1 Flight/Float Hours (B)(7)(E)
Remarks:
(B)(7)(E)was scheduled for a RADAR patrol mission in the (B)(7)(E), (B)(7)(D) with an
additional request from the $(B)(7)(E)$, $(B)(7)(D)$ Marine Unit to $(B)(7)(E)$, $(B)(7)(D)$
(B)(7)(E), (B)(7)(D) Also an intelligence
gathering request from $(B)(7)(E)$, $(B)(7)(D)$ Marine Unit $(B)(7)(E)$, $(B)(7)(D)$
^{((7)(E),(B)(7)(D)} was completed.
During the mission at approximately $(B)(7)(E)$
moored to a dock at (B)(7)(E) There were
three suspects servicing the vessel. Additionally the suspects were observed
moving from the STOI to a house located (B)(7)(E)
snap shot photo along with the coordinates were passed to the [B](7)(E), (B)(7)(D) Marine Unit case agent.
At (B)(7)(E) with no further activity observed on the STOI, (B)(7)(E) departed the
area to support the mission request from the CBP (B)(7)(E), (B)(7)(D)and (B)(7)(E), (B)(7)(D)
to search for an $(B)(7)(E)$, $(B)(7)(D)$
(B)(7)(E), (B)(7)(D)
The Sea Search RADAR (B)(7)(E)
and the RADAR was secured. The remainder of the flight was conducted utilizing
the IR sensor. No suspect targets were observed in the reported transit area.
and it is defined in the disapposition will be described in the reported than one
On the RTB one more observation of the (B)(7)(E) was made to assure
that it had not departed and the information was passed to the case agent.
and it had not departed and the information was passed to the sade agent.
Next flight is scheduled for $(B)(7)(E)$
Prepared by: Office of Air and Marine (B)(6), (B)(7)(C)
rependency and one of the sold making the sold of the
FOUO/LAW ENFORCEMENT SENSITIVE

U.S. Customs and Border Protection Office of AIR & MARINE Assistant Commissioner's Report

March 24, 2011

CBP UAS Operations

National Air Security Operations

NASOC - Cocoa Beach

Date: (B)(7)(E)

In Support Of: CBP-Air and Marine

Sorties: 1 Flight/Float Hours(B)(7)(E)

Remarks:

(B)(7)(E) was scheduled for an EO/IR patrol mission in the (B)(7)(E), (B)(7)(D)

requested search of (B)(7)(E), (B)(7)(D) Sorted 9 vessels (B)(7)(E), (B)(7)(D) to for further investigation.

(B)(7)(E)

NASOC-Corpus Christi

Date: (B)(7)(E)

In Support Of: CBP-Air and Marine

Sorties: 0 Flight/Float Hours: (B)(7)(E)

Remarks:

NASOC-CC was scheduled to fly the (B)(7)(E)in support of the

(B)(7)(E)

. Mission canceled

(B)(7)(⊨)

(B)(7)(E)

NASOC-CC is scheduled for Federated Operations with SV on (B)(7)(E) Hand Over is scheduled for (B)(7)(E) Central Time.

Prepared by: Office of Air and Marine (B)(6), (B)(7)(C)

U.S. Customs and Border Protection OFFICE OF AIR & MARINE Assistant Commissioner's Report

March 30, 2011

CBP UAS Operations National Air Security Operations NASOC - Sierra Vista Date: (B)(7)(E) In Support Of: CBP-Border Patrol Flight/Float Hours(B)(7)(E) Sorties: 1 CBP110 was scheduled for a (B)(7)(E) Law Enforcement / Training mission supporting the b with focus on the B(7)(E), B(7)(D) CBP110 responded to B(7)(E), B(7)(D) BLM (B)(7)(E), (B)(7)(D)request to survey a wild fire in the request to image vehicles involved in an on-going (b) (7)(E) case. During patrol (B)(7)(E) CBP110 detected a group of 15 attempting to cross the border fence. BP agents were notified and results are pending. Additionally, one BP agent request resulted in the apprehension of 3 individuals and one Sensor Operator APE was successfully completed.

Prepared by: Office of Air and Marine (B)(6), (B)(7)(C)

U.S. Customs and Border Protection OFFICE OF AIR & MARINE Assistant Commissioner's Report

April 1, 2011

CBP UAS Operations
National Air Security Operations
NASOC - Sierra Vista
Date: (B)(7)(E)
In Support Of: CBP-Border Patrol
Sorties: 1 Flight/Float Hours (B)(7)(E)
CBP110 was scheduled for a (B)(7)(E) aw Enforcement / Training mission supporting
the \bigcirc with focus on the \bigcirc (B)(7)(E) Two collections from the current
target deck were accomplished and CBP110 again responded to (b) (7) request to
image dump trucks involved in an on-going (0) (7)(E) case and a BLM request to
survey a wildfire on the border (B)(7)(E), (B)(7)(D)

Five agent requests were supported; one resulted in the detection and apprehension of 3 individuals.

(B)(7)(E)	
(B)(7)(E)	C-550 chase was launched from
Tucson and an uneventful landing was performe	d. (B)(7)(E)
(B)(7)(E)	

Prepared by: Office of Air and Marine (B)(6), (B)(7)(C)

U.S. Customs and Border Protection OFFICE OF AIR & MARINE Assistant Commissioner's Report

April 2 – 4, 2011

CBP UAS Operations

National Air Security Operations
NASO <u>C - Grand Forks</u>
Date: (B)(7)(E)
In Support Of: CBP-Air and Marine
Sorties: 1 Flight/Float Hours(B)(7)(E)
Remarks:
LRE proficiency was conducted for one AIA. LRE PIC training was conducted for
one AIA. MCE PIC proficiency was conducted for three AIA's. In addition to
training, CBP104 conducted pre-flood SAR Imagery of the Red River Valley,
collecting (B)(7)(E) of SAR imagery in support of flood operations in the red
river valley imaging 7 of 22 targets and 9 bridges. CBP104 collected (B)(7)(E)of
SAR imagery on one target in support of the Border Patrol. CBP104 departed
late $(B)(7)(E)$
NASOC - Sierra Vista
Date: (B)(7)(E)
In Support Of: CBP-Border Patrol
Sorties: 1 Flight/Float Hours(B)(7)(E)
Remarks: CBP110 was scheduled for a (B)(7)(E)Law Enforcement / Training mission
supporting the with focus on (B)(7)(E) Two collections from the current target deck were accomplished and 110 again responded to
The request to image dump trucks involved in an on going by Off
request to image dump trucks involved in an on-going (b) (7)(E case and a BLM request to survey a wildfire on the border Five agent requests
were supported; one resulted in the detection and apprehension of 3 individuals.
(B) $(7)(E)$
(B)(7)(E) C-550 chase was
launched from Tucson and an uneventful landing was performed at (B)(7)(E)
Appropriate notifications are being made (B)(7)(E)
(b)(1)(-)
Prepared by: Office of Air and Marine,(B)(6), (B)(7)(C)

U.S. Customs and Border Protection OFFICE OF AIR & MARINE Assistant Commissioner's Report

April 6, 2011

CBP UAS Operations
National Air Security Operations
NASOC - Grand Forks
Date: (B)(7)(E)

In Support Of: CBP-Air and Marine (B)(7)(E) CBP-Border Patrol (B)(7)(E) FEMA (B)(7)(E), (B)(7)(E) Sorties: 1 Flight/Float Hours (B)(7)(E)

NASOC-GF flew CBP 104 (B)(7)(E) LRE proficiency was conducted for one AIA. MCE PIC proficiency was conducted for five AIA's. MCE/LRE evaluation was successfully accomplished for one AIA. Sensor Operator training was conducted for one AIA.

In addition to training, CBP104 conducted pre-flood SAR Imagery of the Red River Valley, collecting 106 miles of SAR imagery in support of flood operations in the red river valley imaging 13 Red River segment targets, one Devils Lake segment target and 9 bridges. CBP 104 also collected 39 miles of SAR imagery on 6 OPORD targets in support of Border Patrol.

CBP 104 (B)(7)(E)

NASOC - Sierra Vista

Date: (B)(7)(E)

In Support Of: CBP-Air & Marine

Sorties: 1 Flight/Float Hours (B)(7)(E)

CBP125 was scheduled for a (B)(7)(E) Law Enforcement / Training mission supporting the with focus on the (B)(7)(E) Additionally, external payload integration testing is being incorporated into the current mission set.

(B)(7)(E)

Scheduled IP and LRE training accomplished followed by ongoing collections and limited support of one (B)(7)(E)BP agent request; no significant results.

Prepared by: Office of Air and Marine (B)(6), (B)(7)(C)

U.S. Customs and Border Protection OFFICE OF AIR & MARINE Assistant Commissioner's Report

April 8, 2011

<u>CBP UAS Operations</u>
National Air Security Operations
NASOC - Grand Forks

Date: (B)(7)(E)

In Support Of: CBP-Air and Marine (B)(7)(E)/ CBP-Border Patrol (B)(7)(E)=EMA(B)(7)(E), (B)(7)(D)

Sorties: 1 Flight/Float Hours:(B)(7)(E)

CBP108 launched completing LRE PIC training for one AIA, LRE Proficiency training for one AIA and MCE Proficiency training for four AIA's.

CBP108 collected (B)(7)(E) of SAR imagery in support of flood operations in the red river valley imaging 15 targets.

CBP108 collected (B)(7)(E)of SAR imagery in support of the Border Patrol.

Prepared by: Office of Air and Marine (B)(6), (B)(7)(C)

U.S. Customs and Border Protection OFFICE OF AIR & MARINE Assistant Commissioner's Report

April 12, 2011

National Air Security Operations

NASOC - Corpus Christi

Date: (B)(7)(E)

In Support Of: CBP-Air and Marine

Sorties: 1 Flight/Float Hours (B)(7)(E)

Remarks:

NASOC-CC flew a Consolidated Mission with CBP-159 in the (B)(7)(E)

in support of (B)(7)(E), (B)(7)(D) (B)(7)(E)

(B)(7)(E) (B)(7)(E), (B)(7)(D)

Surveillance was conducted on several areas of interest in the vicinity of and along (B)(7)(E), (B)(7)(D) ith excellent results. Many of the (B)(7)(E) argets of interest were observed and had little to no activity.

NASOC-CC is scheduled for Consolidated Operations in support of (B)(7)(E) on (B)(7)(E)

NASOC - Grand Forks

Date: (B)(7)(E)

In Support Of: CBP-Border Patrol

Sorties: 1 Flight/Float Hours (B)(7)(E)

Remarks:

NASOC-GF flew CBP 108 (B)(7)(E) LRE proficiency was conducted for one AIA. MCE PIC proficiency was conducted for four AIA's. Sensor Operator training was conducted for one AIA. LRE PIC training was accomplished for one AIA.

In addition to training, CBP108 conducted (B)(7)(E) of flood SAR/EO Imagery of the Red River, Sheyenne River, and the Pembina River, collecting (B)(7)(E) of SAR imagery (B)(7)(E) imaging 5 river segment targets and 18 bridge spot targets. CBP 108 also collected (B)(7)(E) of SAR imagery on 2 OPORD targets in support of Border Patrol.

Next flight is scheduled for (B)(7)(E)

Prepared by: Office of Air and Marine (B)(6), (B)(7)(C)

U.S. Customs and Border Protection OFFICE OF AIR & MARINE Assistant Commissioner's Report

April 14, 2011

CBP UAS Operations
National Air Security Operations
NASOC - Grand Forks

Date: (B)(7)(E)

In Support Of: OTHER Other Agency Name: FLOOD SUPPORT

Sorties: 1 Flight/Float Hours (B)(7)(E)

Remarks:

NASOC-GF flew CBP 108 (B)(7)(E) LRE PIC training was accomplished for one AIA. MCE PIC proficiency was conducted for six AIA's and Sensor Operator training was conducted for one AIA.

In addition to training, CBP 108 collected SAR/EO imagery of overland flooding in Montana and North Dakota in support of ongoing emergency flood operations. CBP 108 collected (B)(7)(E)of SAR imagery on thirteen levees, twelve dams and ten river segments. CBP 108 also collected (B)(7)(E)of SAR imagery on two OPORD targets in support of the Border Patrol

NASOC - Cocoa Beach

Date: (B)(7)(E)

In Support Of: CBP-Air and Marine Sorties: 1 Flight/Float Hours (B)(7)(E)

Remarks:

CBP 113 Imagery only flight flown in the (B)(7)(E)

Imaged numerous fishing and sail boats around (B)(7)(E) and numerous sail boats (B)(7)(E) Additionally classified 4 aircraft (B)(7)(E) and 5 aircraft (B)(7)(E)

and and an appecifically and an extensive ladder search (B)(7)(E), (B)(7)(E), (B)(7)(E), (B)(7)(E), (B)(7)(E), (B)(7)(D) an extensive ladder search (B)(7)(E), (B)(7)(D) with negative results.

Prepared by: Office of Air and Marine (B)(6), (B)(7)(C)

U.S. Customs and Border Protection OFFICE OF AIR & MARINE Assistant Commissioner's Report

April 15, 2011

CBP UAS Operations

National Air Security Operations

National Air Security Operations Center - Grand Forks

Date: (B)(7)(E)

In Support Of: FEMA – FLOOD SUPPORT Sorties: 1 Flight/Float Hours:(B)(7)(E)

Remarks:

NASOC-GF flew CBP 104 (B)(7)(E) LRE PIC proficiency was conducted for one

AIA. MCE PIC proficiency was conducted for two AIA's.

In addition to training, CBP 104 collected SAR/EO imagery of overland flooding in North Dakota in support of ongoing emergency flood operations. CBP 108 collected (B)(7)(E) of SAR imagery which included three bridges and two river segments. CBP 104 also collected (B)(7)(E) of SAR imagery on two OPORD targets in support of the Border Patrol. CBP 104 also responded to a BP tasking to investigate border activity. Nothing unusual was detected.

Prepared by: Office of Air and Marine, (B)(6), (B)(7)(C)

U.S. Customs and Border Protection OFFICE OF AIR & MARINE Assistant Commissioner's Report

April 19, 2011

CBP UAS Operations
National Air Security Operations
NASOC - Grand Forks

Date: (B)(7)(E)

In Support Of: FEMA, FEDERAL EMERGENCY MANAGEMENT AGENCY

Sorties: 1 Flight/Float Hours: (B)(7)(E)

Remarks:

NASOC-GF flew CBP 104 (B)(7)(E) LRE proficiency was conducted for one AIA. MCE PIC proficiency was conducted for three AIA's. Sensor operator training was conducted for one AIA. LRE PIC training was accomplished for one AIA, and one AIA successfully completed a MCE annual proficiency examination.

In addition to training, CBP104 conducted (B)(7)(E) of flood SAR/EO imagery of the Red River, Sheyenne River, and the Pembina River, collecting (B)(7)(E) of SAR imagery in support of flood operations. CBP 104 imaged 7 river segment targets and three dams. CBP 104 also collected (B)(7)(E) of SAR imagery on 2 OPORD targets in support of Border Patrol.

Prepared by: Office of Air and Marine, (B)(6), (B)(7)(C)

U.S. Customs and Border Protection OFFICE OF AIR & MARINE Assistant Commissioner's Report

April 20, 2011

CBP UAS Operations

National Air Security Operations Center - Grand Forks

Date: (B)(7)(E)

In Support Of: FEMA, FEDERAL EMERGENCY MANAGEMENT AGENCY

Sorties: 1 Flight/Float Hours(B)(7)(E)

Remarks:

NASOC-GF flew CBP 104 (B)(7)(E) CBP104 conducted (B)(7)(E) of SAR/EO imagery of the Red and Pembina Rivers collecting (B)(7)(E) of SAR imagery in support of ongoing flood operations. CBP 104 also collected (B)(7)(E) of SAR imagery on 3 OPORD targets in support of the Border Patrol.

Additionally, LRE proficiency was conducted for three AIA's. MCE proficiency was conducted for four AIA's. Sensor operator training was conducted for one AIA, and LRE training was conducted for one AIA.

CBP 104 (B)(7)(E)

Prepared by: Office of Air and Marine (B)(6), (B)(7)(C)

U.S. Customs and Border Protection OFFICE OF AIR & MARINE Assistant Commissioner's Report

April 21, 2011

CBP UAS Operations

National Air Security Operations
National Air Security Operations Center - Cocoa Beach
Date: (B)(7)(E)
In Support Of: CBP-Air and Marine,(b) (7)(E)
(b) (7)(E)
Sorties: 1 Flight/Float Hours(B)(7)(E)
Remarks:
CBP 113 was scheduled to fly in the $(B)(7)(E)$ based on the previous
evenings Intelligence with regard to $(B)(7)(E)$, $(B)(7)(D)$
(B)(7)(E), (B)(7)(D) The target was intercepted $(B)(7)(E)$ and
the mission was changed to accommodate intelligence received from the CBP
(B)(7)(E), (B)(7)(D) of $(B)(7)(E), (B)(7)(D)$
An EOIR patrol was conducted that detected 6 vessels one of which was
deemed to be suspect. Ultimately all the STOI's were determined non suspect.
Pilot proficiency training was completed along with ongoing SO instruction.
(B)(7)(E)
National Air Consuity Operations Contag. Crowd Forks
National Air Security Operations Center - Grand Forks Date: (B)(7)(E)
In Support Of: FEDERAL EMERGENCY MANAGEMENT AGENCY (FEMA)
Sorties: 1 Flight/Float Hours(B)(7)(E)
Remarks:
NASOC-GF flew CBP 104 (B)(7)(E) CBP104 conducted (B)(7)(E) of SAR/EO
imagery of the Red, Souris, and Pembina Rivers collecting (B)(7)(E)of SAR
imagery in support of ongoing flood operations. CBP 104 also collected (B)(7)(E)
imagery in support of origining flood operations. OBI 104 also collected (B)(1)(E)

Additionally, LRE proficiency was conducted for two AIA's. MCE proficiency was conducted for six AIA's. LRE training was conducted for one AIA, and one AIA successfully completed a sensor operator qualification check ride.

of SAR imagery on 4 OPORD targets in support of the Border Patrol.

CBP 104 (B)(7)(E)

Prepared by: Office of Air and Marine, (B)(6), (B)(7)(C)

U.S. Customs and Border Protection OFFICE OF AIR & MARINE Assistant Commissioner's Report

April 22, 2011

CBP UAS Operations

National Air Security Operations

National Air Security Operations Center - Grand Forks

Date: (B)(7)(E)

In Support Of: FEMA, FEDERAL EMERGENCY MANAGEMENT AGENCY

Sorties: 1 Flight/Float Hours (B)(7)(E)

Remarks:

Local Mission Number: KRDR(B)(7)(E)ND1

On (B)(7)(E) CBP104 departed KRDR at approximately (B)(7)(E) CBP104 collected SAR/EO imagery of overland flooding in North Dakota in support of ongoing emergency flood operations. CBP 104 collected (B)(7)(E) of SAR imagery on 3 Red River segments and 1 Devil's Lake segment.

Prepared by: Office of Air and Marine (B)(6), (B)(7)(C)

U.S. Customs and Border Protection OFFICE OF AIR & MARINE Assistant Commissioner's Report

April 26, 2011

CBP UAS Operations
National Air Security Operations
NASO - Grand Forks

Date: (B)(7)(E)

In Support Of: FEMA, FEDERAL EMERGENCY MANAGEMENT AGENCY

Sorties: 1 Flight/Float Hours (B)(7)(E)

Remarks:

NASOC-GF flew CBP 104 (B)(7)(E) CBP104 conducted (B)(7)(E) of SAR/EO imagery of the Red, Sheyenne, and Pembina Rivers collecting (B)(7)(E) of SAR imagery in support of ongoing flood operations. CBP 104 also collected (B)(7)(E) of SAR imagery on 3 OPORD targets in support of the Border Patrol.

Additionally, LRE proficiency was conducted for two AlA's. MCE proficiency was conducted for four AlA's. LRE training was conducted for one AlA, and SO training was conducted for one AlA.

Next flight is scheduled for (B)(7)(E)

Prepared by: Office of Air and Marine, (B)(6), (B)(7)(C)

U.S. Customs and Border Protection OFFICE OF AIR & MARINE Assistant Commissioner's Report

April 27, 2011

CBP UAS Operations

National Air Security Operations

NASOC - Grand Forks

Date: (B)(7)(E)

In Support Of: FEDERAL EMERGENCY MANAGEMENT AGENCY (FEMA)

Sorties: 1 Flight/Float Hours (B)(7)(E)

Remarks:

NASOC-GF flew CBP 104 (B)(7)(E) CBP104 conducted (B)(7)(E) of SAR/EO imagery of the Red and Pembina Rivers collecting (B)(7)(E) of SAR imagery in support of ongoing flood operations. CBP 104 also collected (B)(7)(E) of SAR imagery on nine OPORD targets in support of the Border Patrol. Additionally, LRE proficiency was conducted for three AlA's. MCE proficiency was conducted for four AlA's. LRE training was conducted for one AlA. SO training was conducted for one AlA and a MCE annual evaluation was successfully completed for one AlA.

Next flight is scheduled for (B)(7)(E)

Prepared by: Office of Air and Marine(B)(6), (B)(7)(C)

U.S. Customs and Border Protection OFFICE OF AIR & MARINE Assistant Commissioner's Report

April 29, 2011

CBP UAS Operations

National Air Security Operations

National Air Security Operations Center - Sierra Vista

Date: (B)(7)(E)

In Support Of: CBP-Air and Marine

Sorties: 2 Flight/Float Hours(B)(7)(E)

Remarks:

Sorties Scheduled : 2

Sorties Flown

SV Flight Time

DM Flight Time

CBP125

Total Flight Time



UAS Mission # 1: FHU (B)(7)(E)AZ1

CBP125 was scheduled for local MCE/SO training followed by a federated SV/DM Law Enforcement mission supporting the with focus on Target Deck Collections and the (B)(7)(E)

(B)(7)(E) All scheduled MCE and SO training was successfully accomplished. CBP125 conducted a successful hand-off with DM and transitioned into the operational mission. Imagery was collected from 10 locations on the current target deck and wildfires were monitored for BLM.

Prepared by: CBP Office of Air and Marine (B)(6), (B)(7)(C)

U.S. Customs and Border Protection OFFICE OF AIR & MARINE Assistant Commissioner's Report

April 30 - May 2, 2011

CBP UAS Operations
National Air Security Operations
NASOC - Grand Forks

Date: (B)(7)(E)

In Support Of: (b) (7)(E)

-Sorties: 1 Flight/Float Hours(ㅂ)(+)(ㅂ)

Remarks:

NASOC-GF flew CBP 108 (B)(7)(E) MCE PIC proficiency was conducted for two AIAs, and SO training was conducted for one AIA.

In addition to training, CBP 108 collected (B)(7)(E) of SAR Imagery on four OPORD targets in support of the Border Patrol. CBP108 also provided (B)(7)(E) of persistent surveillance on (B)(7)(E) in support of (b) (7)(E)

Next flight is scheduled for (B)(7)(E)

Prepared by: Office of Air and Marine (B)(6), (B)(7)(C)

U.S. Customs and Border Protection OFFICE OF AIR & MARINE Assistant Commissioner's Report

May 3, 2011

CBP UAS Operations
National Air Security Operations
NASOC - Grand Forks

Date: (B)(7)(E)

In Support Of: CBP-Air and Marine and (b) (7)(E)

Sorties: 1 Flight/Float Hours (B)(7)(E)

Remarks

MCE PIC proficiency was conducted for seven AIA's, and SO training was conducted for one AIA. Ground school was conducted for eight students.

In addition to training, CBP 108 collected (B)(7)(E) of SAR Imagery on fifteen OPORD targets in support of the Border Patrol.

CBP108 also provided (B)(7)(E) of persistent surveillance on multiple locations and vehicles in support of $^{(b)}$ (7)(E)

Prepared by: Office of Air and Marine (B)(6), (B)(7)(C)

U.S. Customs and Border Protection OFFICE OF AIR & MARINE Assistant Commissioner's Report

May 4, 2011

CBP UAS Operations
National Air Security Operations Center - Grand Forks
Date: (B)(7)(E)
In Support Of: CBP-Air and Marine
Sorties: 1 Flight/Float Hours (B)(7)(E)
Remarks:
Local Mission Number: KRDR(B)(7)(E)ND1
On (B)(7)(E) CBP108 departed KRDR at approximately (B)(7)(E)
MCE PIC proficiency was conducted for four AIAs, and SO training was
conducted for one AIA. LRE proficiency was accomplished for one AIA. CBP108
collected (B)(/)(E) of SAR imagery in support of the Border Patrol on 2
OPORD targets in $(B)(7)(E)$ CBP108 provided $(B)(7)(E)$
of persistent surveillance on multiple locations in support of ongoing (b) (7)(E)
(b) (7)(E)
Prepared by: Office of Air and Marine (B)(6), (B)(7)(C)

U.S. Customs and Border Protection OFFICE OF AIR & MARINE **Assistant Commissioner's Report**

May 5, 2011

CBP UAS Operations National Air Security Operations NASOC - Grand Forks

Date: (B)(7)(E)

In Support Of: (b) (7)(E)

Flight/Float Hours(ㅂ)(ᄼ)(ㅂ) Sorties: 1

Remarks:

Local Mission Number: KRDR(B)(7)(E)ND1

On (B)(7)(E) CBP108 departed KRDR at approximately (B)(7)(E)

CBP108 provided (B)(7)(E) of persistent surveillance on multiple locations in support of ongoing $^{(b)}$ (7)(E)

Prepared by: Office of Air and Marine (B)(6), (B)(7)(C)

U.S. Customs and Border Protection OFFICE OF AIR & MARINE Assistant Commissioner's Report

May 6, 2011

CBP UAS Operations
National Air Security Operations
NASOC - Grand Forks

Date: (B)(7)(E)

In Support Of: (b) (7)(E)

Sorties: 1 Flight/Float Hours(B)(7)(E)

Remarks:

Local Mission Number: KRDR (B)(7)(E)ND2

CBP108 provided (B)(7)(E) of persistent surveillance on multiple locations in

support of ongoing $^{(b)}(7)(E)$

Prepared by: Office of Air and Marine, (B)(6), (B)(7)(C)

U.S. Customs and Border Protection OFFICE OF AIR & MARINE Assistant Commissioner's Report

May 7 - 9, 2011

<u>CBP UAS Operations</u> National Air Security Operations

NASOC - Grand Forks
Date: (B)(7)(E)

In Support Of: (b) (7)(E)

Sorties: 1 Flight/Float Hours (B)(/)(E)

Remarks:

CBP 104 also provided (B)(7)(E) of persistent surveillance on multiple locations and vehicles in support of (b) (7)(E)

Prepared by: Office of Air and Marine (B)(6), (B)(7)(C)

U.S. Customs and Border Protection OFFICE OF AIR & MARINE Assistant Commissioner's Report

May 12, 2011

CBP UAS Operations
National Air Security Operations
NASOC - Cocoa Beach

Date: (B)(7)(E)

In Support Of: CBP-Air and Marine Sorties: 1 Flight/Float Hours (B)(7)(E)

Remarks:

CBP 113 conducted an Operational mission in the (B)(7)(E)

(B)(7)(E), (B)(7)(D) requested to look (B)(7)(E), (B)(7)(D)

(B)(7)(E), (B)(7)(D) While in route (B)(7)(E), (B)(7)(D) support of a (B)(7)(E), (B)(7)(D)

(B)(7)(E), (B)(7)(D) while advising (D) agents on the ground of ETA and position(B)(7)(E), (B)(7)(D) Maintained surveillance while (D) interviewed the pilots and searched the aircraft. See attached photo's. Search produced negative results.

(B)(7)(E)continued RADAR patrol locating 6 tracks, 3 sailboats, 1 sport fisher and 2 freighters, none were identified as suspect.

After landing maintenance discovered (B)(7)(E) (B)(7)(E)

Next flight is scheduled for (B)(7)(E)

Prepared by: Office of Air and Marine (B)(6), (B)(7)(C)

U.S. Customs and Border Protection OFFICE OF AIR & MARINE Assistant Commissioner's Report

May 17, 2011

CBP UAS Operations National Air Security Operations NASOC - Grand Forks Date: (B)(7)(E) In Support Of: CBP-Border Patrol Flight/Float Hours(B)(7)(E) Sorties: 1 Remarks: Local Mission Number: KRDR(B)(7)(E)ND2 On (B)(7)(E) CBP104 departed KRDR at approximately (B)(7)(E) CBP104 collected (B)(7)(E) of SAR imagery in support of the Border (B)(7)(E) Patrol on 6 OPORD targets in CBP 104 provided (B)(7)(E) of persistent surveillance on multiple residences in support of (B)(7)(E), (B)(7)(D) for (0) (7)(E) LRE proficiency was accomplished for one AIA. MCE training was accomplished for one AIA. Sensor Operator Training was conducted for two SOs. MCE IP training was accomplished for one AIA. MCE

Prepared by: Office of Air and Marine (B)(6), (B)(7)(C)

proficiency was accomplished for three AIAs.

U.S. Customs and Border Protection OFFICE OF AIR & MARINE **Assistant Commissioner's Report**

May 19, 2011

CBP UAS Operations

National Air Security Operations

National Air Security Operations Center - Grand Forks

Date: (B)(7)(E)
In Support Of: INVESTIGATIONS Flight/Float Hours(B)(7)(E) Sorties: 1

Remarks:

Local Mission Number: KRDR (B)(7)(E) ND1

On (B)(7)(E) CBP104 departed KRDR at approximately (B)(7)(E)

CBP 104 provided (B)(7)(E) of persistent surveillance on multiple residences in

support of

Prepared by: Office of Air and Marine(B)(6), (B)(7)(C)

U.S. Customs and Border Protection OFFICE OF AIR & MARINE Assistant Commissioner's Report

June 2, 2011

CBP UAS Operations

National Air Security Operations

National Air Security Operations Center - Grand Forks

Date: (B)(7)(E)

In Support Of: CBP-Air and Marine

Sorties: 1 Flight/Float Hours(B)(7)(E)

Rémarks:

NASOC-GF flew CBP 104 (B)(7)(E) MCE PIC proficiency was conducted for six AIAs and LRE proficiency was conducted for three AIAs. Sensor operator training was conducted for two SO students, and a MCE IP evaluation was successfully accomplished for one AIA.

In addition to training, CBP 104 collected (B)(7)(E) of SAR Imagery on three OPORD targets in support of the Border Patrol. CBP104 also provided (B)(7)(E) of persistent surveillance on multiple locations and vehicles in support of the (b) (7)(E)

Next flight is scheduled for (B)(I)(E)

Prepared by: Office of Air and Marine (B)(6), (B)(7)(C)

U.S. Customs and Border Protection OFFICE OF AIR & MARINE Assistant Commissioner's Report

June 7, 2011

CBP UAS Operations National Air Security Operations
National Air Security Operations
National Air Security Operations Center - Grand Forks
Date: (B)(7)(E)
In Support Of: CBP-Air and Marine, Border Patrol, NDANG
Sorties: 1 Flight/Float Hours(B)(7)(E)
NASOC-GF flew CBP 104 (B)(7)(E) MCE PIC proficiency was conducted for
five AIAs and LRE proficiency was conducted for three AIAs. Sensor operator
training was conducted for two SO students.
In addition to training, CBP 104 collected (B)(7)(E) of SAR imagery on four
OPORD targets in support of the Border Patrol. CBP104 also conducted flood
EO/IR and SAR imagery collection of the $(B)(7)(E)$ and $(B)(7)(E)$
in support of the North Dakota Army National Guard.
CBP104 (B)(7)(E)

Prepared by: Office of Air and Marine (B)(6), (B)(7)(C)

U.S. Customs and Border Protection OFFICE OF AIR & MARINE Assistant Commissioner's Report

June 8, 2011

CBP UAS Operations
National Air Security Operations
National Air Security Operations Center – Corpus Christi
Date: (B)(7)(E)
In Support Of: CBP-Air and Marine
Sorties: 1 Flight/Float Hours (B)(7)(E)
Consolidated Mission in the $(B)(7)(E)$ in support of joint law
enforcement operations. Spent majority of mission time conducting surveillance
of (B)(7)(E) The suspicious activity observed included a large group
of persons loitering in the area with various vehicles dropping off bundles and
supplies. (b) (7)(E) requested maximum time on (B)(7)(E), (B)(7)(E) and CBP provided of coverage beyond scheduled
(B)(7)(E), (B)(7)(D)and CBP provided of coverage beyond scheduled
mission time. U.S. Navy and ATC readily accommodated extended flight.
The next law enforcement mission is scheduled for $(B)(7)(E)$
(DV0) (DV7)(O)
Prepared by: Office of Air and Marine (B)(6), (B)(7)(C)

U.S. Customs and Border Protection OFFICE OF AIR & MARINE Assistant Commissioner's Report

June 9, 2011

CBP UAS Operations **National Air Security Operations** National Air Security Operations Center - Grand Forks Date: (B)(7)(E) In Support Of: CBP-Air and Marine, OBP, NDANG Sorties: 1 Flight/Float Hours(B)(7)(E) CBP 104: MCE PIC proficiency was conducted for 4 AIAs, and LRE proficiency was conducted for 2 AIAs. Sensor operator training was conducted for one SO student, and a Sensor Operator check-ride was successfully accomplished for one SO student. In addition to training, CBP 104 collected (B)(7)(E) of SAR Imagery on 9 OPORD targets in support of the Border Patrol, CBP104 also collected EO/IR imagery and (B)(7)(E) of SAR imagery of the (B)(7)(E) and support of the North Dakota Army National Guard. Next flight is scheduled for (B)(7)(E) Update: NASOC-GF SAR Support to (5) (7)(=) on (B)(7)(E) NASOC-GF provided gerial support for (B) The investigation thus far has yielded (B)(7)(E))(E), (B)(7)(D) (B)(7)(E), (B)(7)(D) Updated statistics will follow when available. National Air Security Operations Center - Sierra Vista Date: (B)(7)(E) In Support Of: CBP-Air and Marine, (b) (7)(E), BLM/Forest Service Flight/Float Hours (B)(7)(E) CBP119: Federated SV-DM law enforcement mission supporting the and US Forrest Service/BLM Fires. (B)(7)(E)(B)(7)(E), (B)(7)(D) Conducted surveillance of (B)(7)(E) Itrain yard with no smuggling activity to report. CBP 119 flew on 2 targets of the target deck. On the (B)(7)(E) target multiple groups of 15-20 were found staging at the ranch. We additionally located group of 15-20 pushing north to the fence. (B)(7)(E), (B)(7)(C), (B)(7)(D) notified. AMOC also notified Border Patrol. CBP-119 had to RTB before Operating Experience (IOE) was conducted for new MCE pilot.

CBP110: MCE and SO training. One MCE pilot lesson and one SO APE were conducted.

National Air Security Operations Center - Corpus Christi Date: (B)(7)(E) In Support Of: CBP-Air and Marine Sorties: 1 Flight/Float Hours (B)(7)(E) NASOC-CC flew a Consolidated Mission in the (B)(7)(E) in support of joint law enforcement operations. CBP-159 spent the majority of mission time conducting surveillance of (B)(7)(E) (B)(7)(E) less than The suspicious activity observed included a large group of persons loitering in the area. CBP Mongoose aircraft has confirmed that this was (B)(7)(E) staging activity targets from the (B)(7)(E)were covered. (D) product for On RTB supported (B)(7)(E), evening. The next law enforcement mission is scheduled for

- FOUO/LAW-ENFORCEMENT SENSITIVE --

U.S. Customs and Border Protection OFFICE OF AIR & MARINE Assistant Commissioner's Report

June 10, 2011

CBP UAS Operations National Air Security Operations National Air Security Operations Center - Corpus Christi Date: (B)(7)(E) In Support Of: CBP-Air and Marine Flight/Float Hours (B)(7)(E) Sorties: 1 NASOC-CC flew a Consolidated Mission in the (B)(7)(E) in support of joint law enforcement operations. (B)(7)(E)Spent majority of mission time conducting surveillance of (B)(7)(E)A total of ten targets from the target deck were covered today. In addition, DPS Command Post requested (B)(7)(E), (B)(7)(D)(B)(7)(E), (B)(7)(D)air and ground forces arrived at the (B)(7)(E) scene. (B)(7)(E)The next law enforcement mission (federated) is scheduled for Prepared by: Office of Air and Marine (B)(6), (B)(7)(C)

U.S. Customs and Border Protection OFFICE OF AIR & MARINE Assistant Commissioner's Report

June 11 - 13, 2011

CBP UAS Operations

National Air Security Operations

NASOC - Sierra Vista

Date: (B)(7)(E)

In Support Of: CBP-Air and Marine

Sorties: 0 Flight/Float Hours (B)(7)(E)

Remarks:

Mission # 1: FHU(B)(7)(E)AZ1 - CBP119

CBP119 was scheduled for training and federated SV-DM law enforcement mission supporting the and US Forest Service/BLM Fires. Mission was

(B)(7)(E)

Mission # 2: FHU (B)(7)(E)AZ2 - CBP110

CBP110 was scheduled for MCE, SO training. (B)(7)(E)
(B)(7)(E)
Mississippi Disaster Relief missions (B)(7)(E)

Prepared by: CBP Office of Air and Marine (B)(6), (B)(7)(C)

U.S. Customs and Border Protection OFFICE OF AIR & MARINE Assistant Commissioner's Report

June 14, 2011

CBP UAS Operations National Air Security Operations NASOC - Grand Forks

Date: (B)(7)(E)

In Support Of: CBP-Air and Marine

Flight/Float Hours (B)(7)(E) Sorties: 1

Remarks:

NASOC-GF conducted federated operations with CBP110 from NASOC-CC.

CBP110 provided support to the U.S. Geological Survey (USGS) through the collection of electro-optical, thermal infrared and (B)(7)(E)of Synthetic Aperture Radar (SAR) geo-reference strips. The data was collected over levees located along the Mississippi river spanning the states of (B)(7)(E)

In addition to the USGS support mission, MCE proficiency was completed on eight AlA's. Sensor Operator training was conducted for one SO student. Cockpit Procedural Training was conducted for four students.

Next scheduled flight is federated operations with NASOC-CC on (B)(7)(E)

Prepared by: Office of Air and Marine (B)(6), (B)(7)(C)

U.S. Customs and Border Protection OFFICE OF AIR & MARINE **Assistant Commissioner's Report**

June 15, 2011

CBP UAS Operations

National Air Security Operations

National Air Security Operations Center - Grand Forks

Date: (B)(7)(E)

In Support Of: CBP-Air and Marine

Sorties: 1 Flight/Float Hours (B)(7)(E)

Remarks:

NASOC-GF conducted federated operations with CBP110 from NASOC-CC.

CBP110 provided support to the U.S. Geological Survey (USGS) through the collection of electro-optical, thermal infrared and (B)(7)(E) of Synthetic Aperture Radar (SAR) geo-reference strips. The data was collected over levees located along the Mississippi river spanning the states of (B)(7)(E)

In addition to the USGS support mission, MCE proficiency was completed on six AlAs. Sensor Operator training was conducted for one SO student. Cockpit Procedural Training was conducted for four students.

Next scheduled flight is federated operations with NASOC-CC on (B)(7)(E)

National Air Security Operations Center - Sierra Vista

Date: (B)(7)(E)

In Support Of: CBP-Border Patrol

Sorties Scheduled

(B)(7)(E) Sorties Flown CBP119

SV Total DM Total

Total Flight Time

Remarks:

Mission # 1: FHU(B)(7)(E)AZ1 - CBP119

CBP119 was scheduled for training and federated SV-DM law enforcement mission supporting the (b)

During the training and operational mission CBP119 supported BLM and US Forest Service in response to the (B)(7)(E), (B)(7)(D) The crew provided SAR and IR imagery.

CBP 110 is deployed to Corpus Christi to support Mississippi Disaster Relief missions.

The next SV-DM federated mission is scheduled for (B)(7)(E)

Prepared by: Office of Air and Marine (B)(6), (B)(7)(C)

U.S. Customs and Border Protection OFFICE OF AIR & MARINE **Assistant Commissioner's Report**

June 16, 2011

CBP UAS Operations National Air Security Operations NASOC - Grand Forks

Date: (B)(7)(E)

In Support Of: CBP-Air and Marine Flight/Float Hours (B)(7)(E) Sorties: 1

Remarks:

NASOC-GF conducted federated operations with CBP110 from NASOC-CC.

CBP110 provided support to the U.S. Geological Survey (USGS) through the collection of electro-optical, thermal infrared imagery and (B)(7)(E)of Synthetic Aperture Radar (SAR) geo-reference strips. The data was collected over levees located along the Mississippi river spanning the states of (B)(7)(E)

In addition to (B)(7)(E), (B)(7)(D) support mission, MCE PIC proficiency was completed on five AIAs. Sensor Operator training was conducted for one student. Cockpit Procedural Training was conducted for four students.

Next scheduled flight is federated operations with NASOC-CC on (B)(7)(E)

NASOC - Sierra Vista

Date: (B)(7)(E)

In Support Of: CBP-Border Patrol

Flight/Float Hours(B)(7)(E) Sorties: 1

Remarks:

Mission # 1: FHU(B)(7)(E)AZ1 ? CBP119

CBP119 was scheduled for training and federated SV-DM law enforcement

During the training and operational mission CBP119 supported BLM and US Forest Service in response to the (B)(7)(E), (B)(7)(D) The crew provided SAR and IR imagery. CBP119 also provided (B)(7)(E) of support to (B)(7)(E)

Prepared by: Office of Air and Marine (B)(6), (B)(7)(C)

U.S. Customs and Border Protection OFFICE OF AIR & MARINE Assistant Commissioner's Report

June 17, 2011

<u>CBP UAS Operations</u> National Air Security Operations

NASOC - Grand Forks

Date: (B)(7)(E)

In Support Of: CBP-Air and Marine

Sorties: 1 Flight/Float Hours Federated time)

Remarks:

NASOC-GF conducted federated operations with CBP110 from NASOC-CC.

CBP110 provided support to the U.S. Geological Survey (USGS) through the collection of electro-optical, thermal infrared imagery and (B)(7)(E) of Synthetic Aperture Radar (SAR) geo-reference strips. The data was collected over levees located along the Mississippi river spanning the states of (B)(7)(E)

(B)(7)(E)

In addition to the USGS support mission, MCE PIC proficiency was completed on five AlAs. Sensor Operator training was concluded for one student. Cockpit Procedural Training was conducted for four students.

Next scheduled flight is (B)(7)(E)

NASO<u>C - Sierra V</u>ista

Date: (B)(7)(E)

In Support Of: CBP-Air and Marine

Sorties: 1 Flight/Float Hours (B)(7)(E)

Remarks:

Mission # 1: FHU(B)(7)(E)AZ1 - CBP119

CBP119 was scheduled for training and federated SV-DM law enforcement mission supporting the (B)(7)(E) (B)(7)(E) the DM federated mission (B)(7)(E) MCE and SO training conducted during operational mission which provided EOIR imagery to BLM and USFS(B)(7)(E) in response to the (B)(7)(E), (B)(7)(D) CBP119 also provided (B)(7)(E) of EOIR support to (B)(7)(E)

CBP 110 is deployed to Corpus Christi to support Texas missions, scheduled to return to (B)(7)(E)

Prepared by: Office of Air and Marine (B)(6), (B)(7)(C)

U.S. Customs and Border Protection OFFICE OF AIR & MARINE Assistant Commissioner's Report

June 18 - 20, 2011

CBP UAS Operations

National Air Security Operations

National Air Security Operations Center - Grand Forks

Date: (B)(7)(E)

In Support Of: (b)(7)(E)

Sorties: 1 Flight/Float Hours(B)(/)(E)

Remarks:

CBP104 also provided (B)(7)(E)of persistent surveillance on multiple locations

and vehicles in support of

National Air Security Operations Center - Sierra Vista

Date: (B)(7)(E)

In Support Of: BLM, US Forestry Service Sorties: 2 Flight/Float Hours (B)(7)(E)

Remarks:

Mission # 1: FHU(B)(7)(E)AZ1 CBP119

CBP119 was scheduled for a law enforcement mission supporting the and USFS. Provided EOIR imagery to BLM and USFS (B)(7)(E) in response to the (B)(7)(E), (B)(7)(D)CBP119 also provided (B)(7)(E) of EOIR support to (B)(7)(E)

Prepared by: Office of Air and Marine (B)(6), (B)(7)(C)

U.S. Customs and Border Protection OFFICE OF AIR & MARINE Assistant Commissioner's Report

JUNE 21, 2011

CBP UAS Operations

National Air Security Operations Center - Sierra Vista

Date: (B)(7)(E)

In Support Of: CBP-Air and Marine

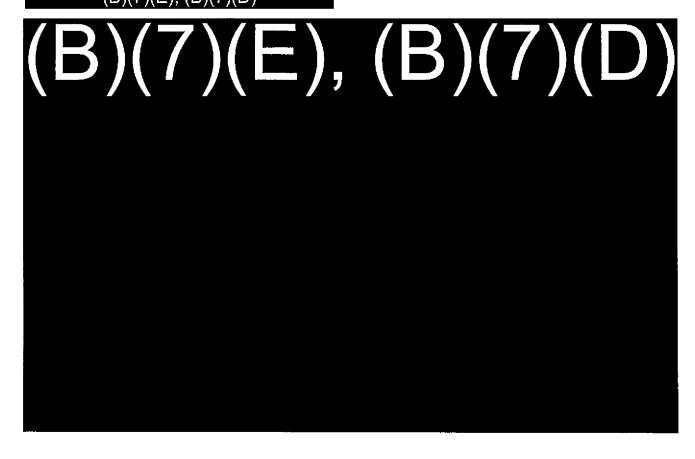
Sorties: 2 Flight/Float Hours(B)(7)(E)

Remarks:

Mission # 1: FHU (B)(7)(E)AZ1 – CBP125

CBP125 was scheduled for a law enforcement mission supporting the (b), BLM and USFS. Provided EOIR imagery to BLM and USFS (B)(7)(E) in response to the (B)(7)(E), (B)(7)(D) CBP125 also conducted training for one SO student.

Mission # 2: FHU(B)(7)(E)AZ2 – CBP110 Conducted federated CC-GF-SV transit mission from CC to SV. CBP110 completed MCE and SO training and provided EOIR imagery to BLM and USFS (B)(7)(E), (B)(7)(D)



U.S. Customs and Border Protection OFFICE OF AIR & MARINE Assistant Commissioner's Report

JUNE 22, 2011

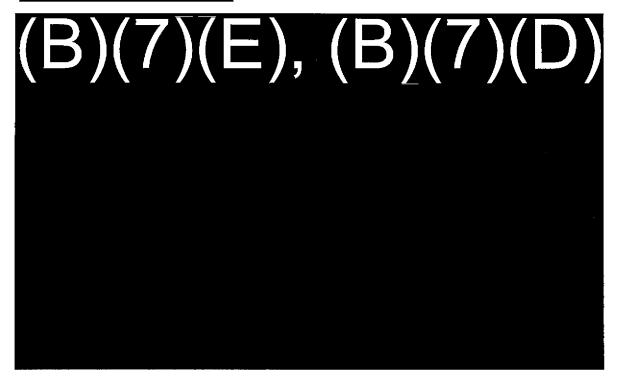
CBP UAS Operations
National Air Security Operations Center – Sierra Vista
Date: (B)(7)(E)
In Support Of: CBP-Air and Marine
Sorties Scheduled (B)(7)(E)
Sorties Flown
Total SV Flight Time
Total DM Flight Time
CBP119 Total
UAS Mission # 1: FHU ^{(B)(7)(E)} AZ1
CBP119 was scheduled for local MCE and SO training followed by a federated
SV/DM law enforcement mission supporting the (B)(7)(E), (B)(7)(D)(b) and
(B)(7)(E)
MCE and SO training events were successfully completed.
During the operation phase of the mission CBP119 provided EOIR imagery to
BLM and USFS in response to the (B)(7)(E), (B)(7)(D) EOIR imagery was also
provided to $(B)(7)(E)$ CBP119 $(B)(7)(E)$
(B)(7)(E) CBP119
(B)(7)(E)
(B)(7)(E), (B)(7)(D)

Prepared by: Office of Air and Marine (B)(6), (B)(7)(C)

U.S. Customs and Border Protection OFFICE OF AIR & MARINE Assistant Commissioner's Report

June 23, 2011

CBP UAS Operations
National Air Security Operations Center – Sierra Vista
Date: (B)(7)(E)
In Support Of: CBP-Air and Marine
Sorties: 1 Flight/Float Hours(B)(7)(E)
UAS Mission # 1: CBP110 was scheduled for MCE/SO training followed by a
Federated SV/DM law enforcement mission supporting the (B)(7)(E), (B)(7)(D)(D)
and (B)(7)(E) MCE and SO training events were successfully
completed as well as EOIR imagery for BLM and USFS in response to the
(B)(7)(E), (B)(7)(D) Total mission time reduced $(B)(7)(E)$ was not supported
due to mission consolidation and single CDO available during entire mission day
UAS Mission # 2: CBP119 was scheduled for MCE/SO training. Mission was
canceled and consolidated into mission #1 (B)(7)(E)
(B)(7)(E)

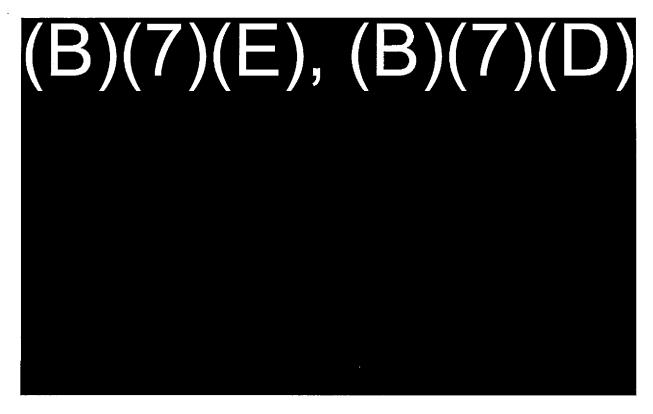


Prepared by: Office of Air and Marine (B)(6), (B)(7)(C)

U.S. Customs and Border Protection OFFICE OF AIR & MARINE Assistant Commissioner's Report

June 24, 2011

	National Air Security Operations Center - Grand Forks Date: (B)(7)(E) In Support Of: CBP-Air and Marine, FEMA Sorties: 1 Flight/Float Hours (B)(7)(E) NASOC-GF flew its longest mission to date in CBP 104 providing support to the U.S. Federal Emergency Management Agency (FEMA) through the collection of electro-optical, thermal infrared imagery and (B)(7)(E) of Synthetic Aperture Radar including (B)(7)(E) of geo-reference strips on 14 targets. The data was collected for flood operations occurring along the (B)(7)(E) in the (B)(7)(E)
	Additionally, CBP 104 responded to a request for assistance from the $(B)(7)(E)$, $(B)(7)(D)$ providing $(B)(7)(E)$ of persistent surveillance on a location involving $(B)(7)(E)$, $(B)(7)(D)$ CBP 104 was cleared off target at $(B)(7)(E)$ More information will follow.
	MCE training was accomplished for five AlA's.
	Next flight is scheduled for (B)(7)(E)
	National Air Security Operations Center – Sierra Vista Date: (B)(7)(E) In Support Of: CBP-Air and Marine, USFS, (B)(7)(E) Sorties: 1 Flight/Float Hours (B)(7)(E) UAS Mission # 1: CBP110 was scheduled for MCE/SO training followed by a Federated SV/DM law enforcement mission supporting the (B)(7)(E), (B)(7)(D) (D) and (B)(7)(E) MCE and SO training events were successfully completed. EOIR imagery was provided to BLM and USFS in response to the (B)(7)(E), (B)(7)(D) EOIR imagery was also provided to (B)(7)(E) and the JFC.
	UAS Mission # 2: CBP119 was scheduled for MCE/SO training. Mission was canceled and consolidated into mission #1 (B)(7)(E)
Į	Next Federated SV-DM Training/Operational missions (2) scheduled for $(B)(7)(E)$



Prepared by: Office of Air and Marine (B)(6), (B)(7)(C)

U.S. Customs and Border Protection OFFICE OF AIR & MARINE Assistant Commissioner's Report

June 25 - 27, 2011

CBP UAS Operations National Air Security Operations NASOC - Grand Forks

Date: (B)(7)(E)

In Support Of: FEMA, FEDERAL EMERGENCY MANAGEMENT AGENCY

Sorties: 1 Flight/Float Hours (B)(7)(E)

Remarks:

CBP 104 provided support to the U.S. Federal Emergency Management Agency (FEMA) through the collection of electro-optical, thermal infrared imagery and five hours of Synthetic Aperture Radar including (B)(7)(E) of geo-reference strips on 7 targets. The data was collected for (B)(7)(E), (B)(7)(D) occurring along the (B)(7)(E), (B)(7)(D) in the (B)(7)(E), (B)(7)(D).

In Support Of: State/Local

Sorties: 1 Flight/Float Hours (B)(7)(E)

Remarks:

CBP 104 continued surveillance on a rural location where (B)(7)(E) CBP provided persistent surveillance and ROVER operations while (B)(7)(E), (B)(7)(D) served an arrest warrant

for three suspects, ending the standoff. All three suspects were taken into custody and officers seized personal and stolen property including livestock and firearms of an undermined value.

NASOC - Sierra Vista Date: (B)(7)(E)

In Support Of: CBP-Air and Marine

Sorties: 1 Flight/Float Hours(B)(7)(E)

Remarks:

Sorties Scheduled : 2

Sorties Flown : (B)(7)(E)

Total SV Flight Time

Total DM Flight Time

Total

UAS Mission # 1: FHU (B)(7)(E)AZ1

CBP110 was scheduled for MCE/SO training, followed by a Federated SV/DM law enforcement mission supporting the (B)(7)(E) and (B)(7)(E)

law enforcement mission supporting the (B)(7)(E)

MCE and SO training

events were successfully completed. EOIR imagery was provided to BLM and USFS in response to the (B)(7)(E), (B)(7)(D) EOIR imagery was also provided to (B)(7)(E)

UAS Mission # 2: FHU(B)(7)(E)AZ2
CBP119 was scheduled for MCE/SO training. Mission 2 (B)(7)(E)

Next Federated SV-DM Training/Operational missions (2) scheduled for (B)(7)(E)

Prepared by: Office of Air and Marine (B)(6), (B)(7)(C)

U.S. Customs and Border Protection OFFICE OF AIR & MARINE Assistant Commissioner's Report

JUNE 29, 2011

CBP UAS Operations

National Air Security Operations

National Air Security Operations Center - Grand Forks

Date (B)(7)(E)

In Support Of: FEMA, FEDERAL EMERGENCY MANAGEMENT AGENCY

Sorties: 1 Flight/Float Hours (B)(7)(E)

Remarks:

NASOC-GF flew CBP104 in support of the Federal Emergency Management Agency (FEMA) through the collection of electro-optical, thermal infrared imagery and (B)(7)(E) of geo-reference Synthetic Aperture Radar strips on seven targets. The data was collected for (B)(7)(E), (B)(7)(D) occurring along the (B)(7)(E), (B)(7)(D) and the (B)(7)(E), (B)(7)(D)

Additionally, CBP104 collected (B)(7)(E) of SAR imagery on five OPORD targets in support of the Border Patrol.

MCE proficiency was accomplished on four AlAs. LRE proficiency was conducted on one AlA. LRE training was conducted on one AlA and sensor operator training was conducted for one AlA.

Next flight is scheduled for (B)(7)(E)

Prepared by: OAM (B)(6), (B)(7)(C)

U.S. Customs and Border Protection OFFICE OF AIR & MARINE Assistant Commissioner's Report

JUNE 30, 2011

CBP UAS Operations
National Air Security Operations
National Air Security Operations Center - Grand Forks
Date (B)(7)(E)
In Support Of: OAM
Sorties: 1 Flight/Float Hours (B)(7)(E)
Remarks:
NASOC-GF flew CBP 104 (B)(7)(E) CBP 104 collected (B)(7)(E) of SAR Imagery on twelve OPORD targets in support of the Border Patrol. CBP 104 also provided (B)(7)(E) of persistent surveillance on multiple locations and vehicles in support of (D)(7)(E)

LRE proficiency was accomplished for two pilots. MCE proficiency was accomplished for four AIAs, and LRE training was conducted on one AIA.

CBP 104 (B)(7)(E)

Prepared by: OAM(B)(6), (B)(7)(C)

U.S. Customs and Border Protection OFFICE OF AIR & MARINE **Assistant Commissioner's Report**

July 7, 2011

CBP UAS Operations National Air Security Operations NASOC - Grand Forks

Date: (B)(7)(E)

In Support Of: (b) (7)(E)

Sorties: 1 Flight/Float Hours (B)(7)(E)

Remarks:

Local Mission Number: KRDR (B)(7)(E) ND1

On (B)(7)(E) CBP108 departed KRDR at approximately (B)(7)(E)

CBP108 provided (B)(7)(E) of persistent surveillance on multiple locations in MCE/LRE

support of the (b) (7)(E) proficiency was accomplished for three pilots.

Prepared by: Office of Air and Marine (B)(6), (B)(7)(C)

U.S. Customs and Border Protection OFFICE OF AIR & MARINE **Assistant Commissioner's Report**

July 9 – 11, 2011

CBP UAS Operations

National Air Security Operations

National Air Security Operations Center - Grand Forks

Date: **(B)(7)(E)**

In Support Of: OTHER Other Agency Name: NOAA

Sorties: 1 Flight/Float Hours(B)(7)(E)

Remarks:

On (B)(7)(E) CBP108 departed KRDR at approximately (B)(7)(E) CBP 108 provided support to the National Oceanic and Atmospheric

Administration (NOAA) through the collection of electro-optical, thermal infrared imagery and Synthetic Aperture Radar including (B)(7)(E) of geo-reference strips on 5 targets. The data was collected for (B)(7)(E), (B)(7)(D) occurring along

the (B)(7)(E), (B)(7)(D)

Date: (B)(7)(E)

In Support Of: (b) (7)(E)

Sorties: 1 Flight/Float Hours(B)(7)(E)

Remarks:

On (B)(7)(E) CBP108 departed KRDR at approximately (B)(7)(E)

CBP108 provided (B)(7)(E) of persistent surveillance on multiple locations in

support) in conjunction with

Prepared by: CBP Air and Marine(B)(6), (B)(7)(C)

U.S. Customs and Border Protection OFFICE OF AIR & MARINE Assistant Commissioner's Report

July 12, 2011

CBP UAS Operations
National Air Security Operations
NASOC - Grand Forks

Date: (B)(7)(E)

In Support Of: OTHER

Other Agency Name: NOAA

Sorties: 1

Flight/Float Hours(B)(7)(E)

Remarks:

Local Mission Number: KRDR(B)(7)(E)ND1

On (B)(7)(E) CBP108 departed KRDR at approximately (B)(7)(E)
CBP 108 provided support to the National Oceanic and Atmospheric
Administration (NOAA) through the collection of electro-optical, thermal infrared imagery and Synthetic Aperture Radar including (B)(7)(E) of geo-reference strips on five targets. The data was collected for (B)(7)(E) occurring along the

(B)(7)(E)

Prepared by: Office of Air and Marine (B)(6), (B)(7)(C)

U.S. Customs and Border Protection OFFICE OF AIR & MARINE Assistant Commissioner's Report

July 14, 2011

CBP UAS Operations

National Air Security Operations

National Air Security Operations Center - Grand Forks

Date: (B)(7)(E)
In Support Of: NOAA

Sorties: 1 Flight/Float Hours (B)(7)(E)

Remarks:

Local Mission Number: KRDR (B)(7)(E)ND1

On (B)(7)(E) CBP108 departed KRDR at approximately (B)(7)(E)
CBP 108 provided support to the National Oceanic and Atmospheric
Administration (NOAA) through the collection of electro-optical, thermal infrared imagery and Synthetic Aperture Radar including (B)(7)(E) of geo-reference strips on five targets. The data was collected for (B)(7)(E) occurring along the

(B)(7)(E)

Date: (B)(7)(E)

In Support Of: (b) (7)(E)

Sorties: 1 Flight/Float Hours (B)(/)(E)

Remarks:

Local Mission Number: KRDR (B)(7)(E)ND1

On (B)(7)(E) CBP108 departed KRDR at approximately (B)(7)(E)

CBP108 provided (B)(7)(E) of persistent surveillance on multiple locations in

support in conjunction with (B)(7)(E), (B)(7)(D)

Prepared by: CBP Air and Marine (B)(6), (B)(7)(C)

U.S. Customs and Border Protection OFFICE OF AIR & MARINE Assistant Commissioner's Report

July 15, 2011

CBP UAS Operations
National Air Security Operations
NASOC - Sierra Vista
Date: (B)(7)(E)
In Support Of: CBP-Air and Marine
Sorties: 1 Flight/Float Hours (B)(7)(E)

Remarks:

UAS Mission # 1: FHU(B)(7)(E)AZ1

CBP110 was scheduled for (B)(7)(E) and (B)(7)(E), (B)(7)(E) The operational Mission was canceled (B)(7)(E)

CBP125 was flown in support of training. One MCE student, two SO students and one MCE initial evaluation were successfully accomplished.

Next scheduled flight (B)(7)(E) Training and Operational.

Prepared by: Office of Air and Marine(B)(6), (B)(7)(C)

U.S. Customs and Border Protection OFFICE OF AIR & MARINE Assistant Commissioner's Report

July 19, 2011

CBP UAS Operations
National Air Security Operations
NASOC - Grand Forks

Date: (B)(7)(E)

In Support Of: NOAA, CBP-Air and Marine Sorties: 1 Flight/Float Hours(B)(7)(E)

CBP 108 was flown on a (B)(7)(E) scheduled sortie providing support to the National Oceanic and Atmospheric Administration (NOAA) through the collection of electro-optical, thermal infrared imagery and Synthetic Aperture Radar including (B)(7)(E) of geo-reference strips on three (B)(7)(E) targets. The data was collected for (B)(7)(E) occurring along effected regions of the (B)(7)(E) CBP 108 (B)(7)(E)

LRE proficiency was accomplished for four AlA's. MCE proficiency was accomplished for six AlA's. LRE training was accomplished for one AlA. SO training was accomplished for one AlA.

Next flight is scheduled for (B)(7)(E)

Prepared by: Office of Air and Marine(B)(6), (B)(7)(C)

U.S. Customs and Border Protection OFFICE OF AIR & MARINE Assistant Commissioner's Report

July 20, 2011

CBP UAS Operations

National Air Security Operations
NASOC - Grand Forks
Date: (B)(7)(E)
In Support Of: NOAA, CBP-Air and Marine
Sorties: 2 Flight/Float Hours (B)(7)(E)
NASOC-GF flew CBP108 providing support to the National Oceanic and
Atmospheric Administration (NOAA) through the collection of electro-optical,
thermal infrared imagery and Synthetic Aperture Radar including(B)(7)(E)of geo
reference strips on ten (B)(7)(E) targets. The data was collected for
(B)(7)(E) occurring along effected regions of the $(B)(7)(E)$ New
targets were reached in the $(B)(7)(E)$

LRE proficiency was accomplished for one AIA. MCE proficiency was accomplished for five AIA's. LRE training was accomplished for one AIA.

Prepared by: Office of Air and Marine (B)(6), (B)(7)(C)

U.S. Customs and Border Protection OFFICE OF AIR & MARINE Assistant Commissioner's Report

July 26, 2011

CBP UAS Operations

National Air Security Operations NASOC - Grand Forks Date: (B)(7)(E) In Support Of: CBP-Air and Marine Sorties: 1 Flight/Float Hours(B)(7)(E) Remarks: NASOC-GF flew CBP108 (B)(7)(E) providing support to the National Oceanic and Atmospheric Administration (NOAA) through the collection of electro-optical, thermal infrared imagery and Synthetic Aperture Radar including (B)(7)(E) of geo-reference strips on eleven (B)(7)(E)targets. The data was collected for (B)(7)(E) occurring along effected regions of the (B)(7)(E) (B)(7)(E)New targets were reached in the (B)(7)(E)

LRE proficiency was accomplished for two AIA's. MCE proficiency was accomplished for five AIA's. LRE training was accomplished for one AIA. Sensor Operator training was conducted for two sensor operators. Additionally, Rover testing was completed.

Prepared by: Office of Air and Marine, (B)(6), (B)(7)(C)

U.S. Customs and Border Protection OFFICE OF AIR & MARINE Assistant Commissioner's Report

July 27, 2011

<u>CBP UAS Operations</u> National Air Security Operations NASOC - Grand Forks

Date: (B)(7)(E)

In Support Of: (b) (7)(E) /CBP-Border Patrol

Sorties: 4 Flight/Float Hours (B)(1)(E)

Remarks:

NASOC-GF flew CBP 104 (B)(7)(E) successfully completing an MCF.

NASOC-GF flew CBP 108 (B)(7)(E) collecting (B)(7)(E) of SAR Imagery on three OPORD targets in support of the Border Patrol. CBP 108 also provided (B)(7)(E) f persistent surveillance to an ongoing (B)(7)(E), (B)(7)(D)

LRE training was accomplished for one AIA. MCE training was accomplished for three pilots. LRE proficiency was accomplished for one AIA. MCE proficiency was accomplished for two AIA's. MCE IP Training was accomplished for one AIA. ISO training was accomplished for one Sensor Operator. SO training was conducted for two sensor operator students.

Flight was (B)(7)(E)

Prepared by: Office of Air and Marine (B)(6), (B)(7)(C)

U.S. Customs and Border Protection OFFICE OF AIR & MARINE Assistant Commissioner's Report

August 5, 2011

CBP UAS Operations
National Air Security Operations
NASOC - Grand Forks

Date: (B)(7)(E)

In Support Of: CBP-Air and Marine

Sorties: 1 Flight/Float Hours(B)(7)(E)

Remarks:

NASOC-GF flew CBP 104 (B)(7)(E) providing (B)(7)(E) of persistent

surveillance on multiple buildings and vehicles in support of

Additionally, MCE pilot proficiency was accomplished for three Asia's. LRE proficiency was accomplished for one AIA. MCE pilot training was accomplished for one AIA and two pilots. SO training was accomplished for 2 sensor operators. One USCG sensor operator student successfully completed a sensor qualification evaluation.

Next flight is scheduled for (B)(7)(E)

Prepared by: Office of Air and Marine (B)(6), (B)(7)(C)

U.S. Customs and Border Protection OFFICE OF AIR & MARINE Assistant Commissioner's Report

August 6 - 8, 2011

CBP UAS Operations
National Air Security Operations
NASOC - Grand Forks

Date: (B)(7)(E)

In Support Of: (b) (7)(E)

Sorties: 1 Flight/Float Hours:(B)(/)(E)

Remarks:

Local Mission Number: KRDR(B)(7)(E)ND1

On (B)(7)(E) CBP104 departed KRDR at approximately (B)(7)(E)

NASOC-GF flew CBP 104 provided (B)(7)(E) of persistent surveillance on multiple buildings and vehicles in support of (b) (7)(E)

CBP 104 (B)(7)(E)

Date: (B)(7)(E)

In Support Of; (b) (7)(E)

Sorties: 1 Flight/Float Hours

Remarks:

Local Mission Number: KRDR (B)(7)(E)ND1

On (B)(7)(E) CBP104 departed KRDR at approximately (B)(7)(E)

NASOC-GF flew CBP 104 providing persistent surveillance on multiple buildings and vehicles in support of (b) (7)(E)

Date: (B)(7)(E)

In Support Of: (b) (7)(E)

Sorties: 1 Flight/Float Hours(B)(/)(E)

Remarks:

Total Sorties:

Received Hand-off:

N/A

Transferred Hand-off:

N/A

1

Total Flight Hours:

(B)(7)(E)

Total Federated Hours:

0.0

NASOC-GF flew CBP 104 (B)(7)(E) providing persistent surveillance on multiple buildings and vehicles in support of (b) (7)(c)

Additionally, MCE pilot proficiency was accomplished for four AlA's. MCE pilot training was accomplished for one pilot. SO training was accomplished for one sensor operator student.

CBP 104 (B)(7)(E)

Next flight is scheduled for (B)(7)(E)

Prepared by: Office of Air and Marine (B)(6), (B)(7)(C)

U.S. Customs and Border Protection OFFICE OF AIR & MARINE Assistant Commissioner's Report

August 9, 2011

CBP UAS Operations
National Air Security Operations
NASOC - Grand Forks
UAS Daily SAR (B)(7)(E)

Total Sorties:

1

Received Hand-off:

N/A

Transferred Hand-off:

N/A

Total Flight Hours:

(B)(7)(E)

Total Federated Hours:

0.0

NASOC-GF flew CBP 104 (B)(7)(E) roviding persistent surveillance on multiple buildings and vehicles in support of (b) (7)(E)

Additionally, MCE pilot proficiency was accomplished for six AIA's. An MCE pilot evaluation was accomplished for one AIA. SO training was accomplished for one sensor operator student.

Next flight is scheduled for (B)(7)(E)

Prepared by: Office of Air and Marine (B)(6), (B)(7)(C)